Open Data Platforms: How Open Data Leads to Transparency

Holly St. Clair

ICMA Conference Presenter





SEPTEMBER 24, 2013

OPEN DATA PLATFORMS: HOW OPEN DATA LEADS TO TRANSPARENCY

MAPC's Data Services Group

MISSION: SHARE INFORMATION



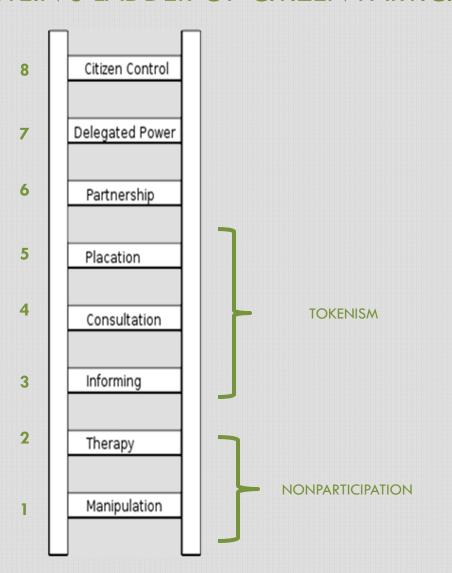
Data

OUR PHILOSOPHY



Decision-Making Power

ARNSTEIN'S LADDER OF CITIZEN PARTICIPATION



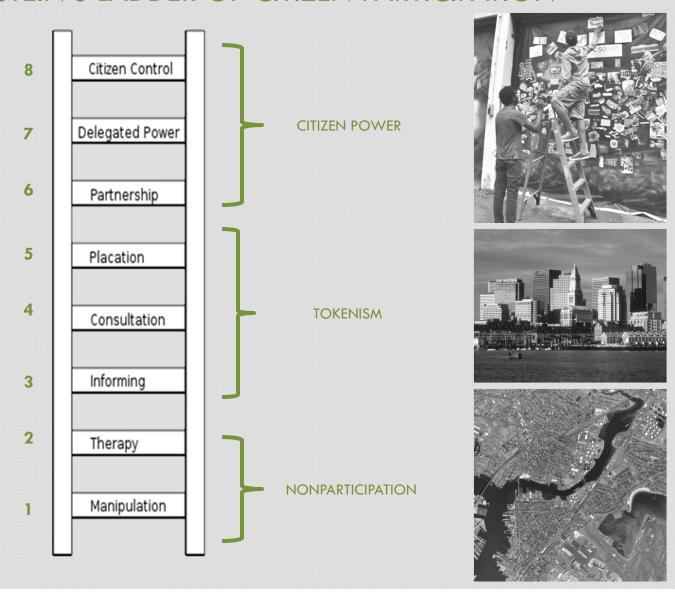






Decision-Making Power

ARNSTEIN'S LADDER OF CITIZEN PARTICIPATION



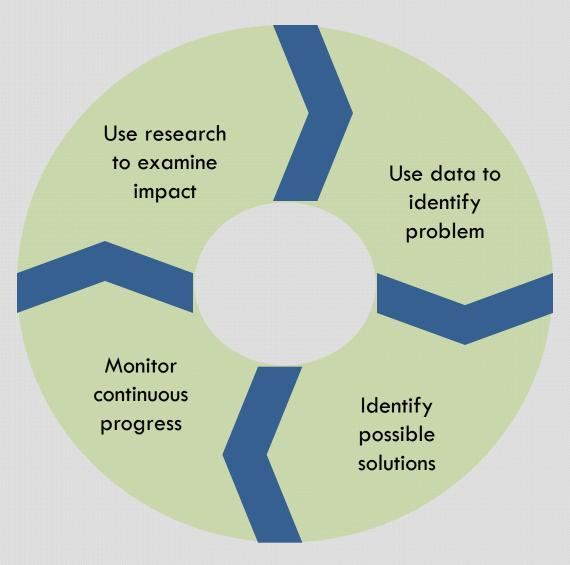
Current Conditions



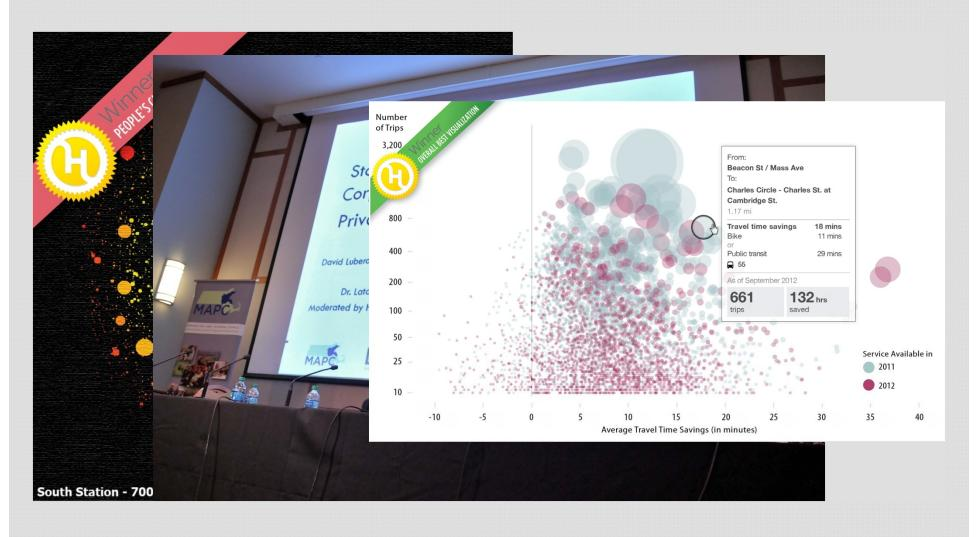
Image: The Govloop Guide: Innovating at the Point of Citizen Engagement

Role of Data in Decision Making


EASTON'S CYCLE OF INQUIRY



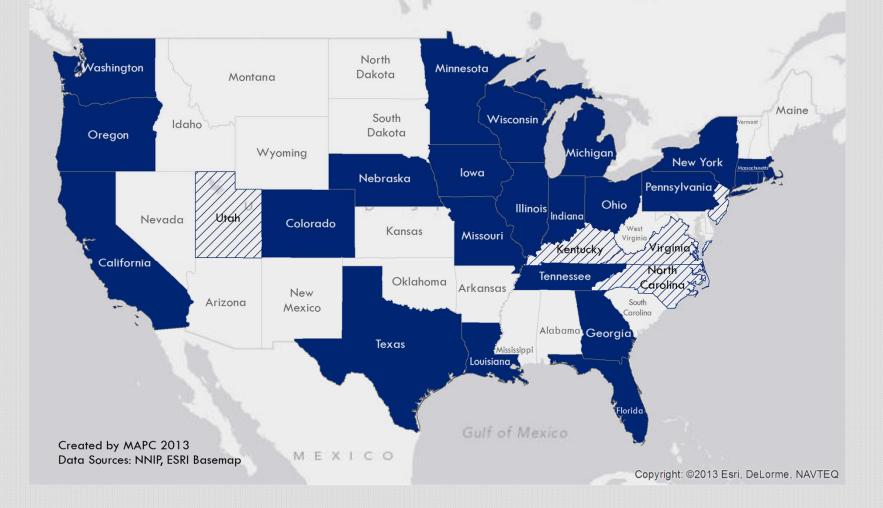
Example of Open Data to Transparency



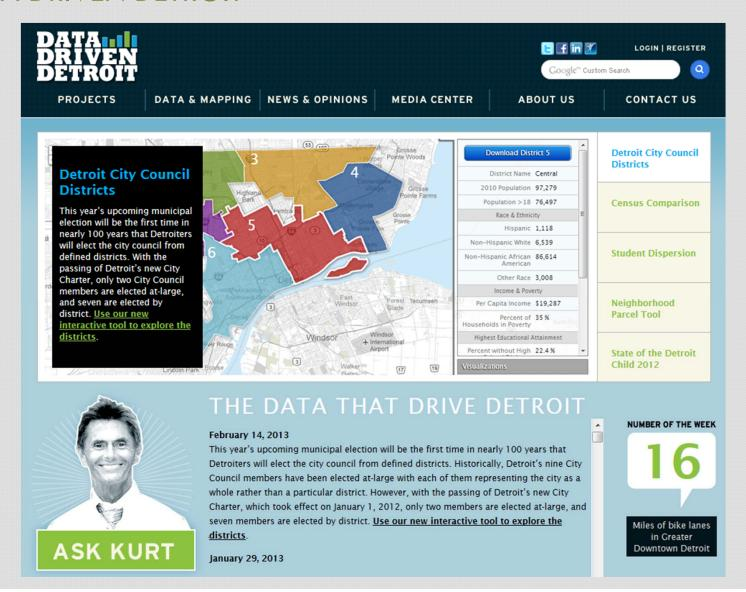
National Neighborhood Indicators Partnership







DATA DRIVEN DETROIT



CONNECTICUT DATA COLLABORATIVE

CONNECTICUT DATA . COLLABORATIVE

CT Commission on Health Equity Portal

ABOUT

DATA CATALOG

WEAVE IT!

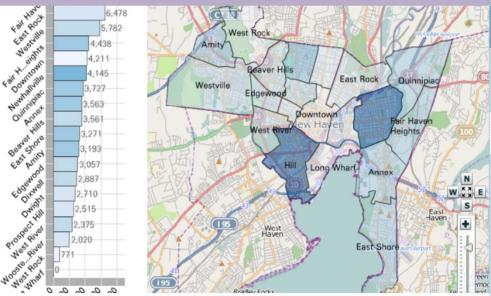
GALLERY RESOURCES

KNOWLEDGE CENTER

IMPROVING THE QUALITY OF HEALTH FOR ALL CONNECTICUT RESIDENTS ADDRESSING INEQUALITIES IN HEALTH OUTCOMES BASED ON RACE, ETHNICITY, GENDER, AND LINGUISTIC ABILITY LEARN MORE

VISUALIZE THE DATA USING OUR POWERFUL TOOLS.

FIND THE INDICATORS YOU NEED.



LOGIN REGISTER

CT NONPROFIT STRATEGY PLATFORM Data and tools for collaboration & communication

KNOWLEDGE CENTER

Building a body of knowledge about data-its generation and use. >more

NEWS

Access the full CT Health Data Scan here

Upcoming Webinars in Introduction to CTData.org and Advanced Weave. Sign up here

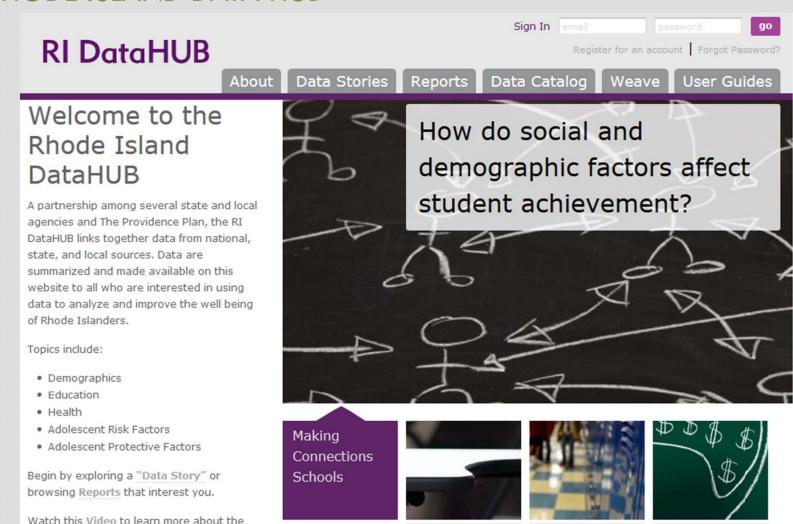
Join the CTdata.org User Group for updates and to get help Find out about Connecticut Open Data Policy Directions and new open data web sites here



RHODE ISLAND DATA HUB

DataHUB and how you can make the most

of your visit.



MIAMI-DADE MATTERS



MDC Health Report Card



Initiative wants to make Little

large trees, corners that flooded in the

rain, homeless men sleeping behind

sidewalks, and a red light that gives

And of course, the speeding bikers.

House Panel Rejects Medicaid

Always the bikes Read the full story

them barely enough time to cross the

Havana more pedestrian friendly

intersection.

Feature Story

Join Our Mailing List

PRESENTING **SPONSOR**

Topic Centers

Promising Practices

Indicator Comparisor

Resource Center

Community Pages >

Contribute Content

Select Language -

INITIATIVE OF:

Translate

Report Assistant



GOLD SPONSORS

MIAMIDADE

Barreiro, Mustalier and fellow Vista Click here to view the Miami Matters-Alegre resident Zoila Zeppenfeldt, all 79 years old, took visitors on a walking tour of their Little Havana neighborhood 2010 Update recently, strolling west from Southwest 22nd Avenue. They pointed out over-

ixora bushes, tripping hazards in uneven you can connect to promising practices, local resources and information that encourages and

Welcome to Miami Matters, an initiative of the Health Council of South Florida!

Measuring What Matters in Miami-Dade County Community Health Report Card.

Miami Matters is a dynamic, interactive web-based information system that provides easy to understand health. environmental and other quality of life indicators for Miami-Dade County. Here promotes informed community action. Miami Matters seeks to provide a road map for collaborative community improvement by highlighting where we have been, where we are and where we



Focus Driven National Safety Council United States Department of Transportation Distraction.gov

Vebsite Survey

Which section of this website do you find most useful?

- News
- Local resources
- Health and social indicators
- Promising practices
- Event calendar

Vote

View Results

Seach Water Quality

View beach water alerts

Provided by the Florida Department of Health

Provided by Switchboard of Miami 211

Home > Community Dashboard

Average Time Period

Measuring what matters in Miami-Dade County

28.8 Comparison: 28.8

Unit percent View the Legend

Report Assistant

ndicator Comparisor

Promising Practices

Advanced Search

Demographics

Fopic Centers

Resource Center 🕨 Community Pages >

Contribute Content

Translate

Search

Select Language -

Firms Owned by Women

28.9 percent Measurement

Period: Location: County: Miami-Dade

U.S. Value Comparison:

Categories: Economy / Economic Climate

What is this Indicator?

This indicator shows the percentage of firms that are owned by women.

Why this is important:

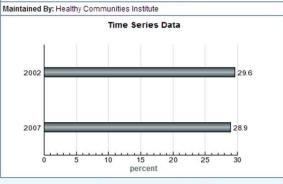
Women-owned firms are those owned by sole proprietors who identified themselves as female or were categorized as female on their applications for a Social Security Number, or, in the case of firms with multiple owners, where 51 percent or more of stock interest, claims or rights were held by females. The percentage of women-owned firms is an indicator of gender equality in the region.

Technical Note: The regional value is compared to the national value.

Source: U.S. Economic Census

URL of Source: http://www.census.gov/

URL of Data: http://www.census.gov/econ/sbo/index.html



Zoom to: County : Miami-Dade - Go

Create Indicator Comparison Report

🚹 Share | 🚮 🗹 📼 🖂 🎑 🖨 🙏 RELATED CONTENT



- Naples Police Department - Security Survey Services
- Have A Dream -
- Overtown NAFC - Resource
- Directory Of Children & Family Services
- Greater Naples Chamber Of Commerce

More

House Panel Rejects Medicaid Expansion Rewards to healthy employees ramping

· Ahead of health care ruling, massaging

public opinion

Congress takes aim at critical Census survey

More

- Unemployed Workers in Civilian Labor Force
- Adults with Health Insurance

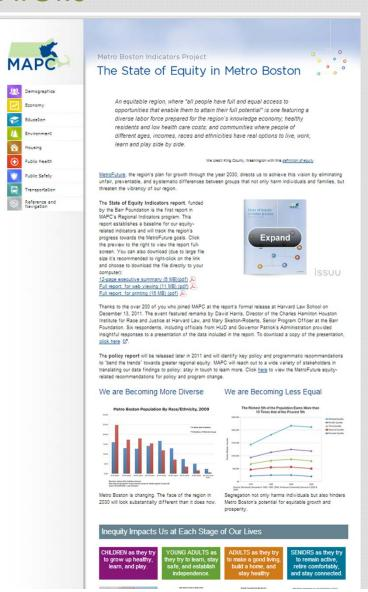
WomenVenture



Metro Boston

DATACOMMON & REGIONAL INDICATORS





MetroBoston Data Common User Profiles



CZARINA BITON

REGIONAL EMERGENCY PREPAREDNESS COORDINATOR

GOALS

Public health emergency preparedness Social justice & civic engagement Visualizing community assets

TOOLS UTILIZED

Community snapshots
Datamap tool

MetroBoston Data Common User Profiles

JOHN FITTERER

NUESTRA COMUNIDAD CDC



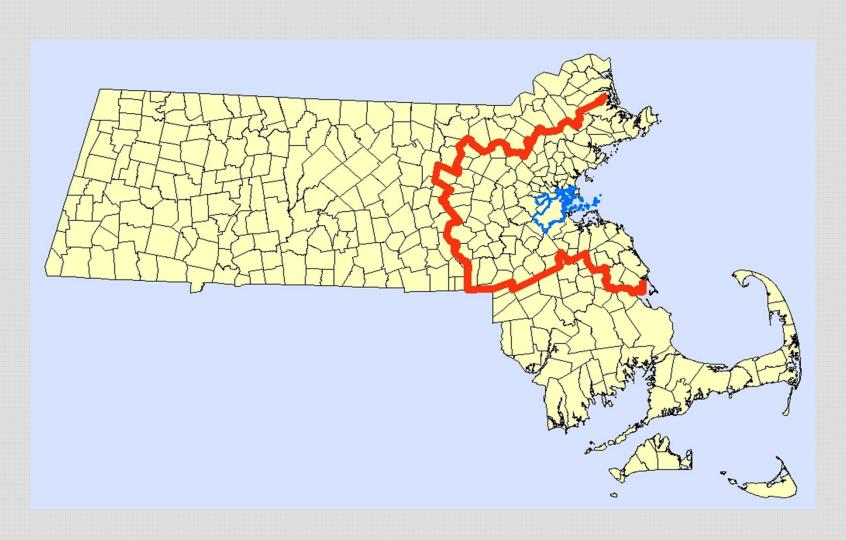
GOALS

Neighborhood foreclosure crisis analysis
Explore connections between lending & race/ethnicity
Proactive, hands-on community analysis
Develop a way to tell story to funders

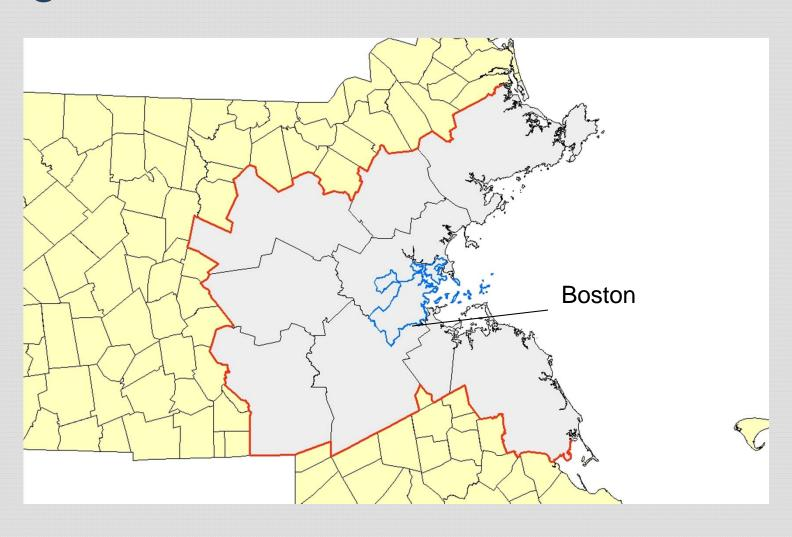
DATA UTILIZED

Subprime lending data
Foreclosure data
Transit, schools and other neighborhood facilities

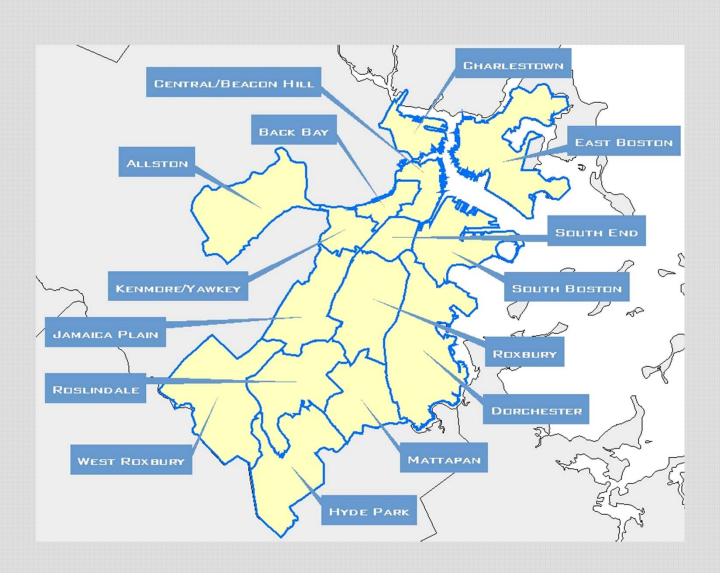
Massachusetts and the Metropolitan Area Planning Council Region



Metropolitan Area Planning Council Region and Boston

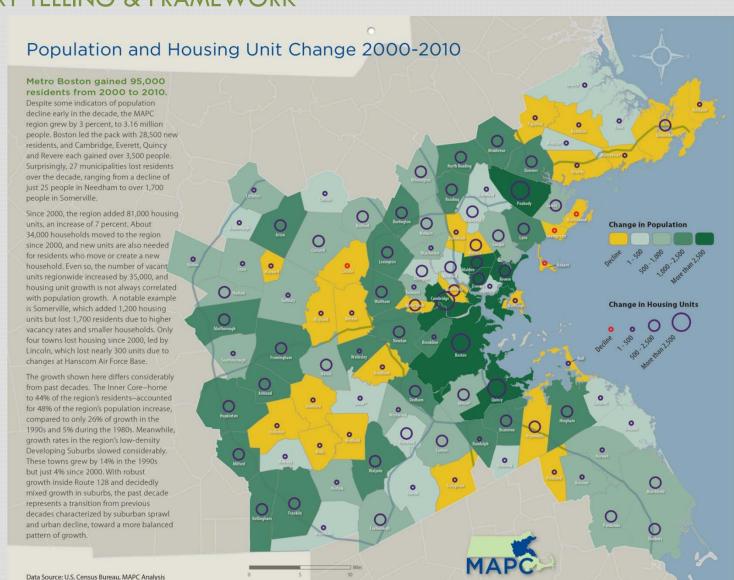


Boston and Neighborhoods



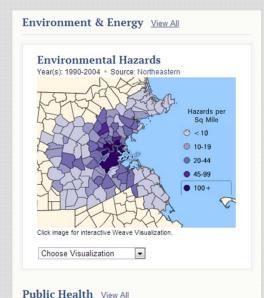
Lessons Learned

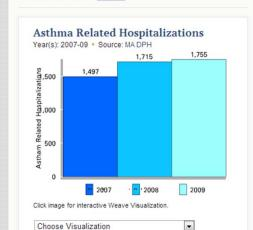
STORY TELLING & FRAMEWORK

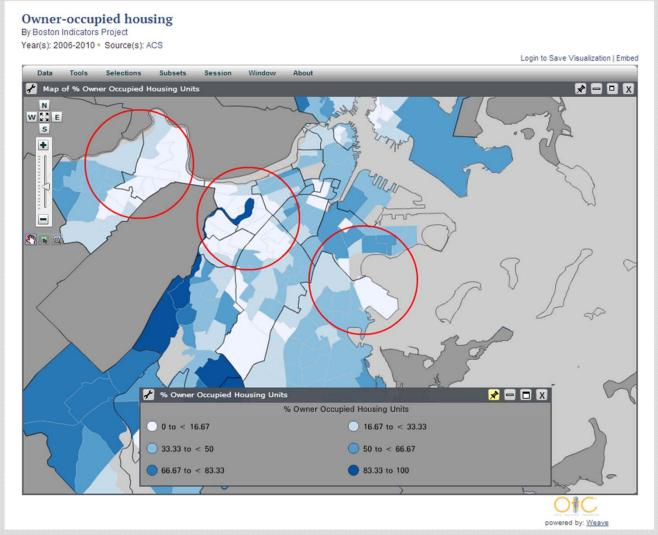


Lessons Learned

INFORMATION INFRASTRUCTURE







Lessons Learned

ADVOCACY AGENDA, IMPARTIAL DATA & CAPACITY BUILDING



..... and the importance of:

PARTNERSHIPS & COLLABORATION



Learn about Boston's neighborhoods and region and access new sources of information through a Research Library and SHAPING THE FUTURE BLOG as well as a HUB OF INNOVATION. Gain in-depth insight into 10 sectors of community life: Civic Vitality, Cultural Life & the Arts, Economy, Education, Environment & Energy, Health, Housing, Public Safety, Technology and Transportation. Read Boston Indicators reports, including the 2012 report: City of Ideas: Reinventing Boston's Innovation Economy.



www.bostonindicators.org

..... and the importance of:

BALANCING IMMEDIATE
DATA NEEDS & BUILDING
DATA SERVICES FOR THE
FUTURE





1,000 MMMM
YOUTH ENGAGED IN
VIOLENCE PREVENTION



*16 MILLION
NEW FEDERAL FUNDS
TO IMPLEMENT
METROFUTURE

MUNICIPALITIES
NEW PLANS
POLICIES AND
PRACTICES

101 3,161,712 146,069 134
UNIQUE CITIES RESIDENTS BUSINESSES COUNCIL
MEMBERS

METROPOLITAN AREA PLANNING COUNCIL 2012 CALENDAR AND ANNUAL REPORT

Promoting Smart Growth and Regional Collaboration

Questions/Comments?

Additional Information...

